

National Center for Applied Transit Technology

- Walking small agencies through the technology landscape
- Producing resources on adopting emerging technologies
 - Zero-emission vehicles, green infrastructure, data management, new software decision-making
 - Lessons learned, trends, strategies
- Providing in-depth technical assistance to adopting new technologies
 - Strike Teams and State Summits
 - Enabling technology transfer
- Developing hands-on workshops to understand how different technologies can be applied
 - Data Management, Digital Tools for Redesigns



N-Catt Staff



Andrew Carpenter
Director
carpenter@ctaa.org



Marcela Moreno
Transit Technologist
moreno@ctaa.org

Presenters

Foursquare ITP



Adam Recchia
Senior
Transportation
Planner/
Data Science Team
Manager



Transit Agency Invitees

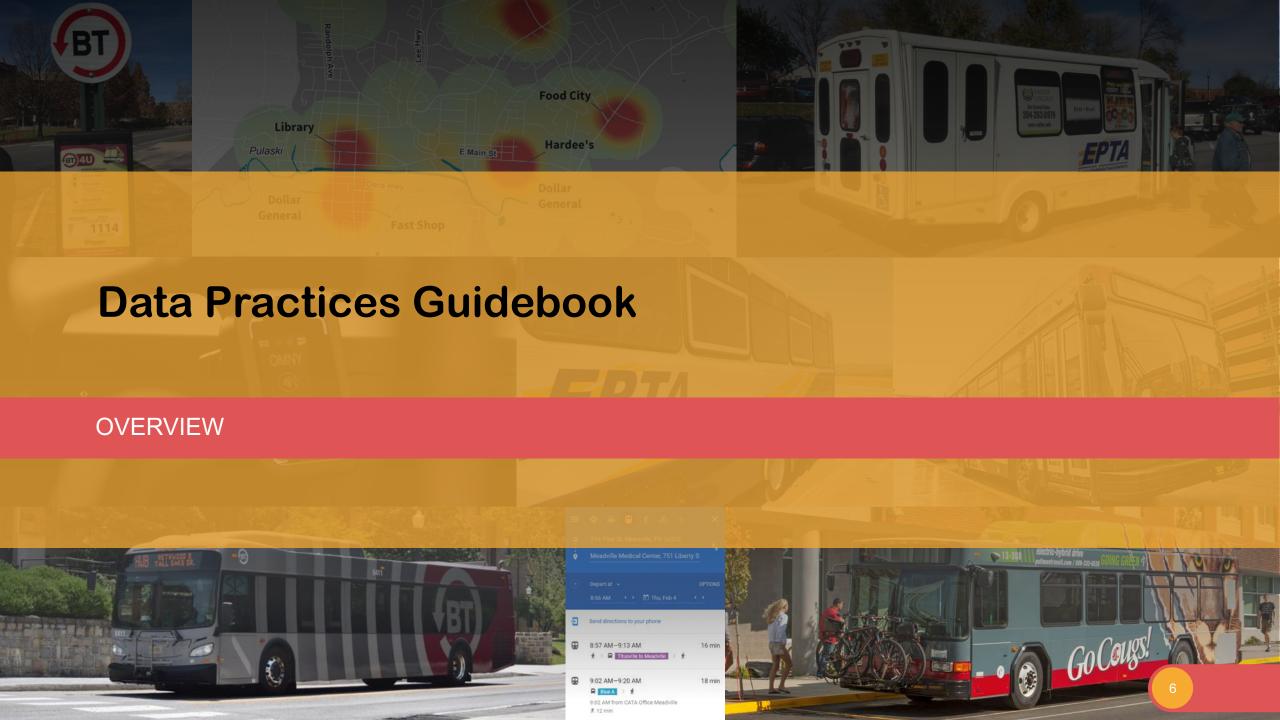
Chelsea Youngs
Planning Specialist at
Crawford Area
Transportation Authority



Reinaldo Germano
Senior
Transportation
Planner

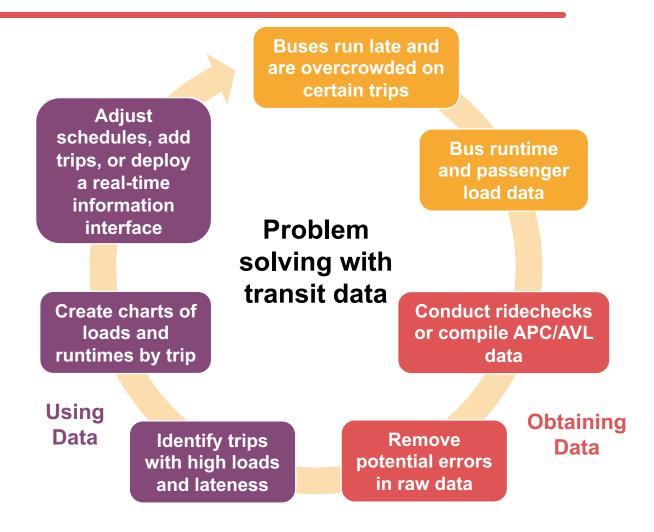


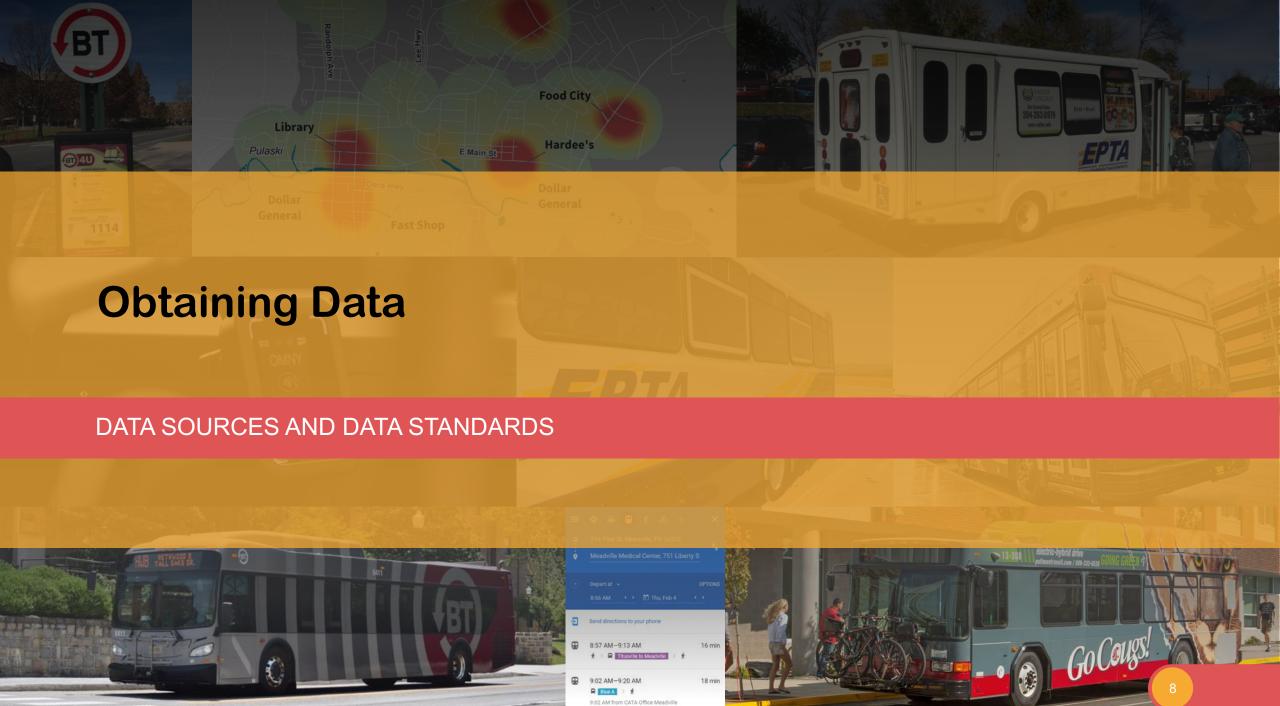
Brad RaderOperations Supervisor at Pullman Transit



What is the Data Practices Guidebook?

- The Data Practices Guidebook outlines how agencies can obtain data and how to use data for planning and monitoring service, leveraging partnerships, and increasing access and equity.
- Several case studies demonstrate how small transit agencies are already implementing good data practices.





Adoption of New Technologies

- New data sources can provide agencies with more data and better data.
- New technologies offer passive data sources which collect data automatically using installed hardware and connected devices.
 - Automatic passenger counting (APC)
 - Automatic vehicle location (AVL)
 - Automatic fare collection (AFC)
- These technologies increase the reliability of data and the amount of data collected.



AutonatiacHase Carle Prison (Articl) evacebox



Customer Information

- The adoption of new data collection technologies can also improve customer access to data.
- Agencies have used AVL data to implement online bus trackers, real-time arrival signage, and texting services with real-time arrival information.
- Similarly, APC systems can in some cases disseminate real-time passenger load data to customers.

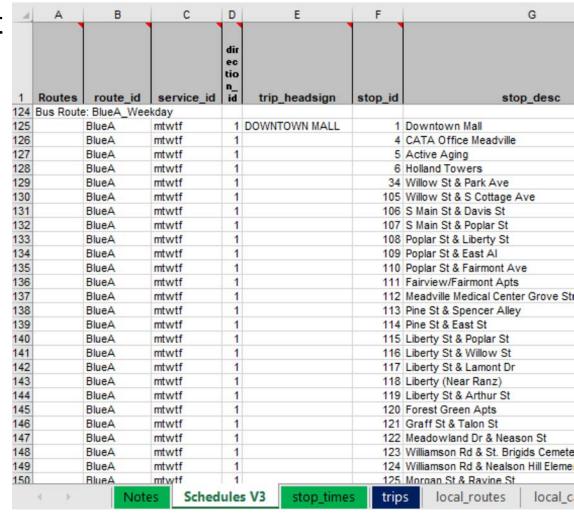


Pullman Transit real-time bus tracker



Industry Data Standards

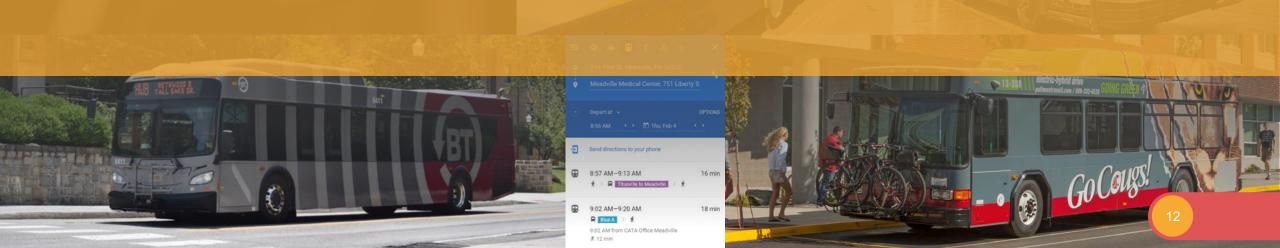
- Managing, analyzing, and sharing transit data is easier and faster when agencies use internal or industrywide data standards.
- Data standards specify which information should be included in a dataset and how it should be formatted.
- Formal data standards, such as GTFS, GTFS-Realtime, or GTFS-Flex allow agencies to use tools that require such data, like Google Maps.



RTAP GTFS Builder tool







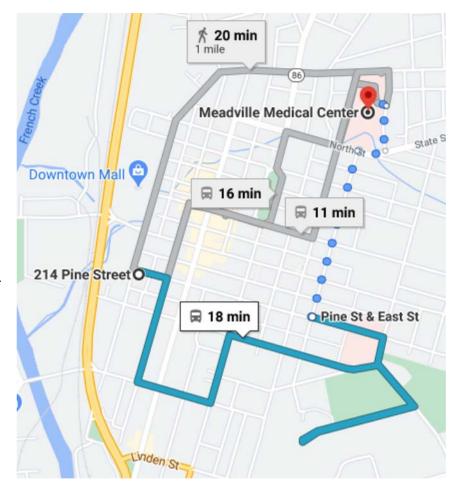
CATA Use of the RTAP GTFS Builder

- Creating a GTFS feed is a great way to organize your agency's schedule data to provide trip planning services for your customers.
- Once feeds are created, they are easy to maintain using the Builder and can lead to new efficiencies with creating schedule brochures and other tasks.



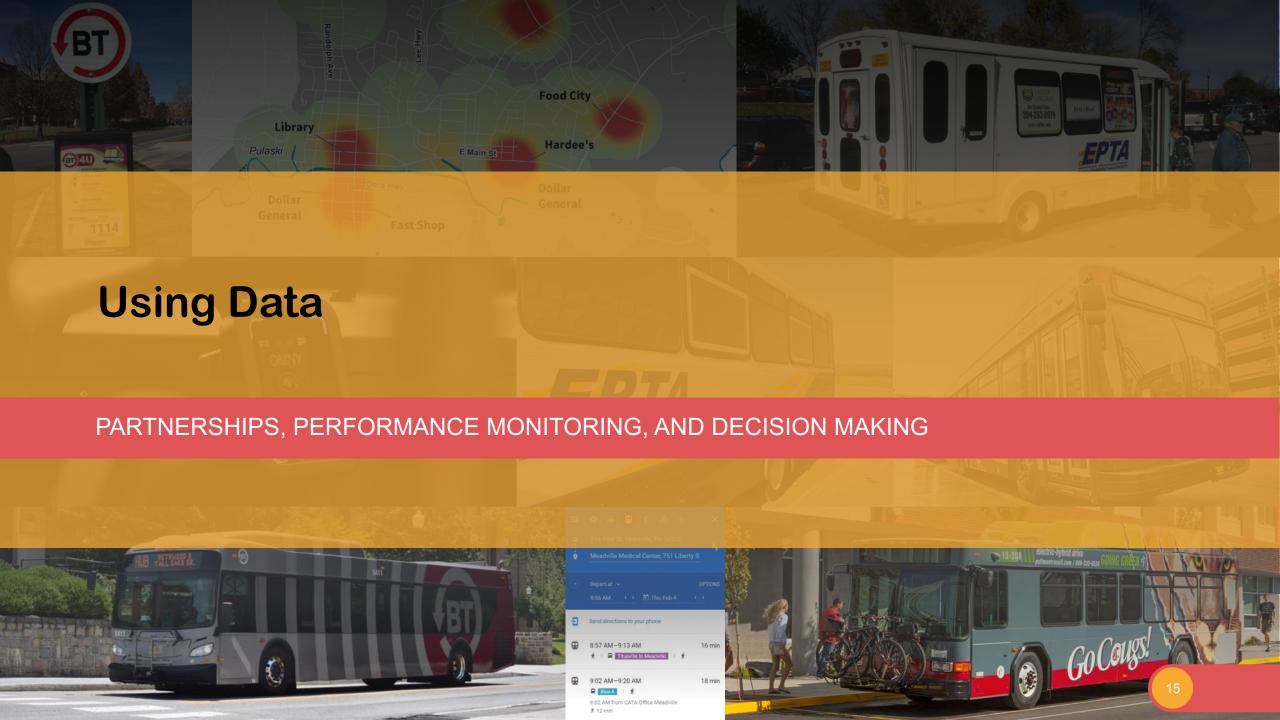
CATA Use of the RTAP GTFS Builder

- This process allowed CATA to review the accuracy of all timetables printed on their website.
- By publishing the schedule data to Google Maps and CATA's online trip planner, phone calls requesting trip planning assistance were drastically reduced.
- Creating the new GTFS feed also forced CATA to better organize their data, particularly for stop locations and route alignments.
- Now that their data is fully recorded in the GTFS format, it is easy to update the feed to reflect new schedule changes.



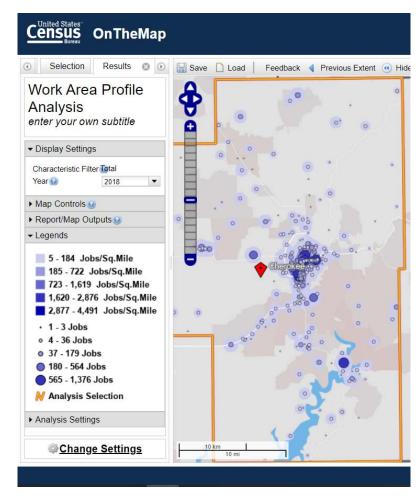
CATA trip planning in Google Maps





External Data and Partnerships

- Data collected or created by other entities
 can be useful to transit agencies when planning
 new routes or making service modifications.
- Partnerships with regional planning organizations, state DOTs, businesses, and universities can increase an agency's access to data such as travel demand data and information on employees or students.
- Agencies with limited resources can also use partners for assistance with data analysis and decision making.



U.S. Census OnTheMap platform



Performance Monitoring and Decision-Making

- The cycle of planning, implementation, and performance monitoring is best supported by data.
- Data can help agencies monitor ridership, schedule adherence, customer satisfaction, and financial performance. This data feeds directly back into the planning process.
- Data-driven planning and performance monitoring require both technology investments and staff know-how.



Take Corrective Action through Planning

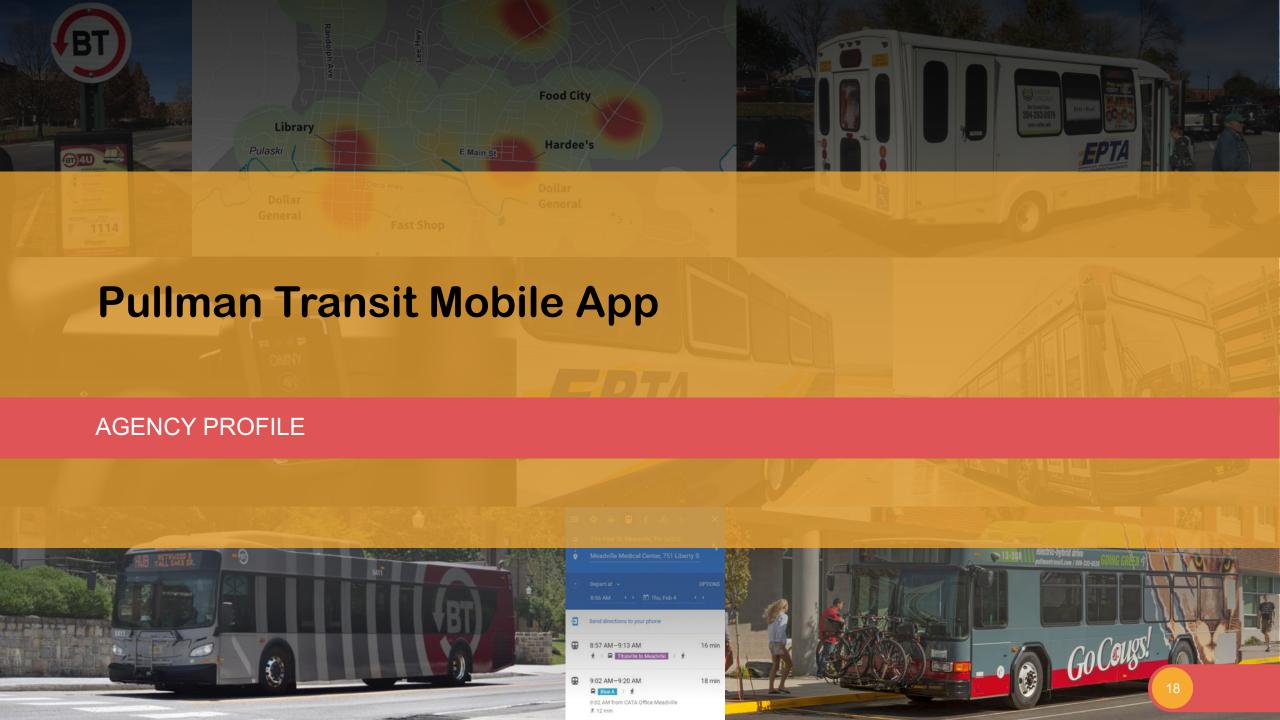


Monitor Performance

Implement Service Changes

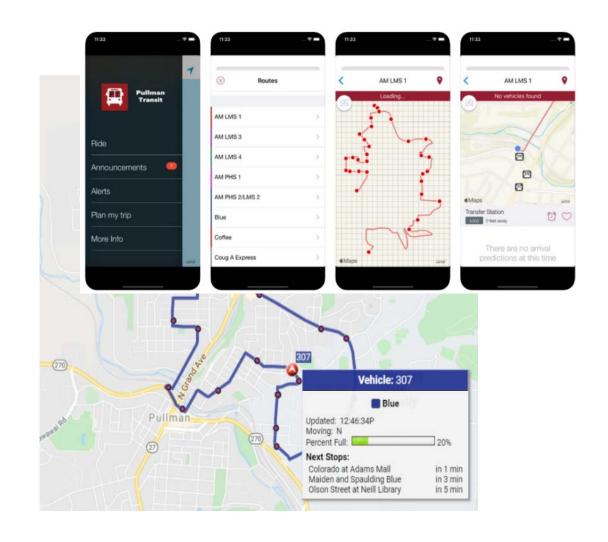


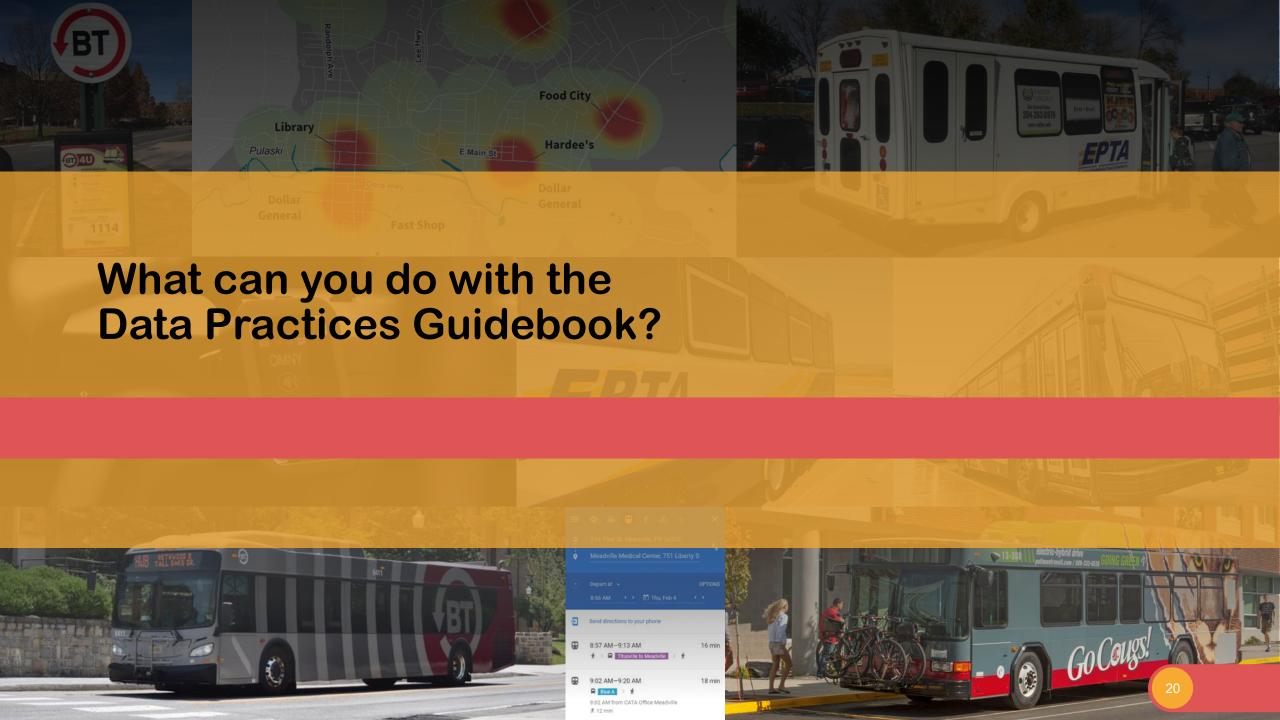




Pullman Transit Mobile App

- App provides:
 - Real-time bus location information
 - Real-time passenger loads on buses
 - Announcements
 - Rider alerts
 - Trip planning
- By providing better customer information, the app drastically cut down on customer service calls
- Staff noted importance of observing technology installation for future troubleshooting





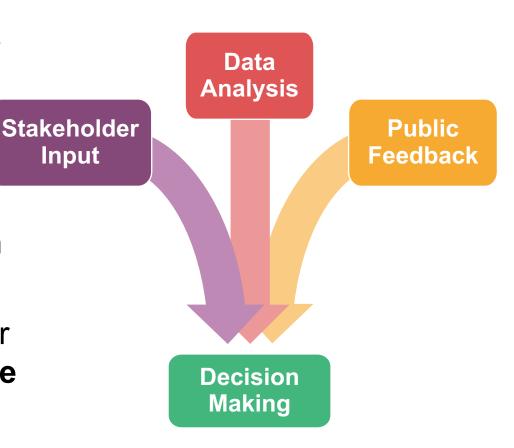
What can you do with this Guidebook?

- Chances are your agency already has data!
- Incorporating good data practices at your agency requires a wide array of strategic considerations:



Data's role in decision-making processes?

- Data does not have all the answers. Especially in aggregate form, data analysis may miss key outliers that the public or stakeholders know about.
- The Guidebook aims to show how data can become a central part of your decision-making process, integrated with other forms of input.
- See the possibilities for using data at your agency and learn what other agencies are doing!

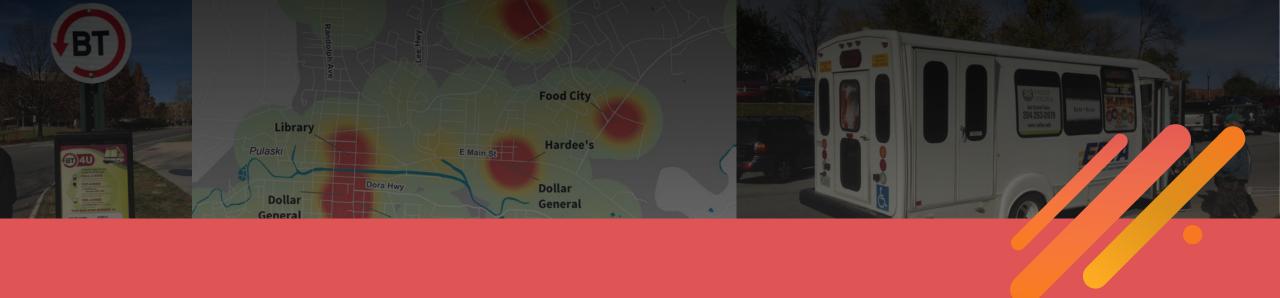


Input

Learn More!

Visit n-catt.org to access more resources and soon download the Data Practices Guidebook to learn more!





THANK YOU

